Public Meeting No. 2: CSO Control Plans Update Typical Year Development, Goals & Priorities

December 15th, 2022













OFFICE OF IMMIGRANT AFFAIRS

WE SPEAK YOUR LANGUAGE HABLAMOS SU IDIOMA FALAMOS A SUA LÍNGUA NOU PALE LANG OU हामी तपाँईको भाषा बोल्दछौँ 我们会说您的语言







Interpretation on a computer Interpretación en una computadora Interpretação em um computador Entèpretasyon nan yon konpitè

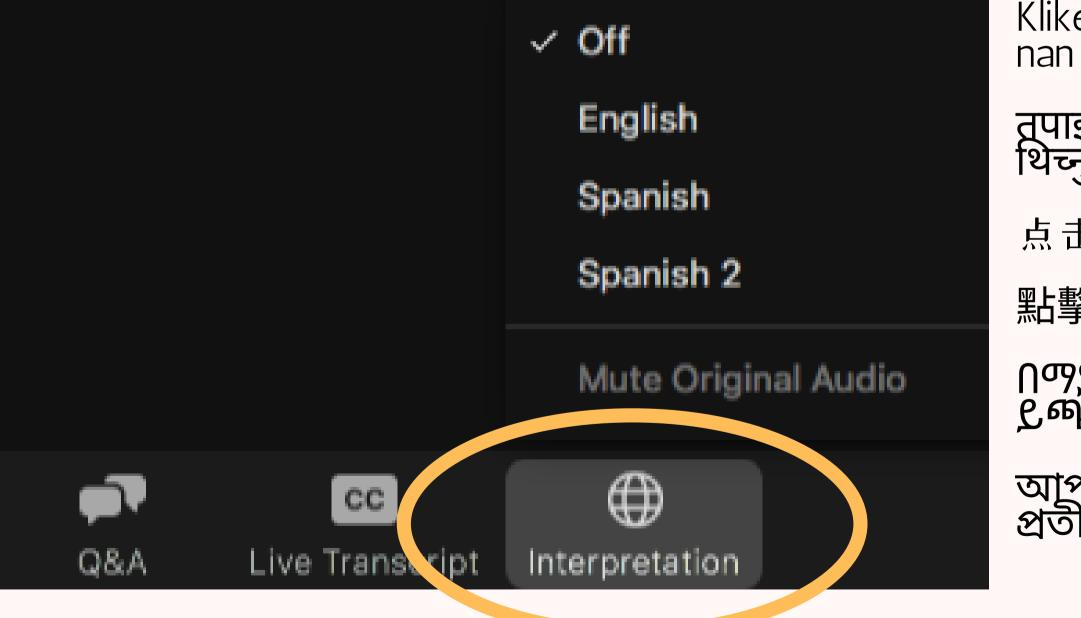
कम्प्युटरमा अनुवाद 在计算机上翻译 在電腦裡翻譯 በኮምፒተር ላይ ትርጓሜ একটি কম্পিউটারে ব্যাখ্যা ترجمة عبر جهاز الكمبيوتر Click on the globe symbol in the bottom right corner of your screen.

nan ekran an.

थिच्नुहोस्।

ይጫኑ።

إضغط على رمز الكرة الأرضية في أسفل الجانب اليمين من الشاشة.



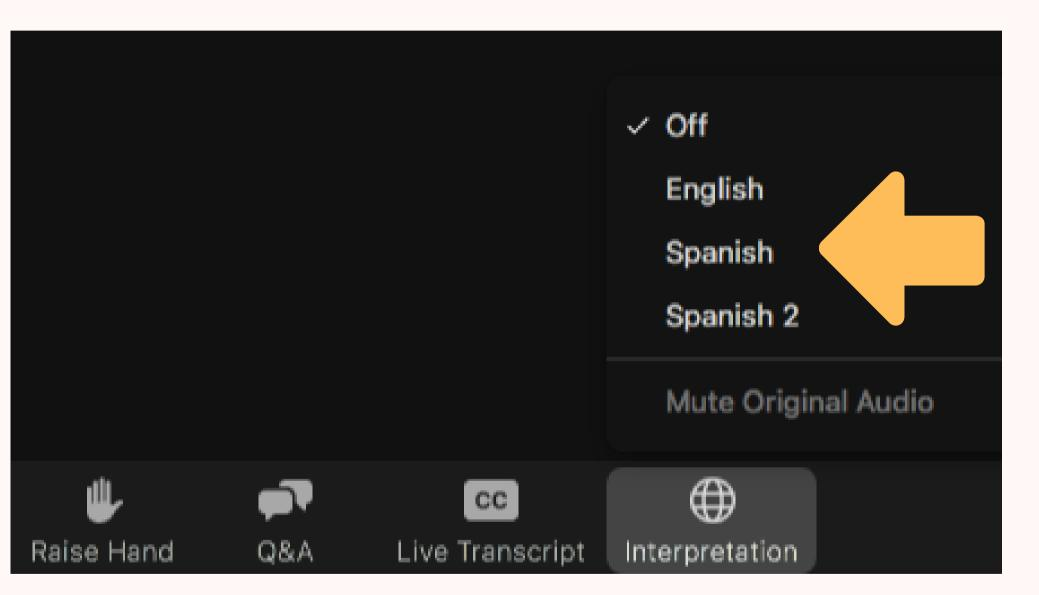
- Haga clic en el globo terráqueo ubicado en la esquina derecha abajo de su pantalla.
- Clique no símbolo de um globo no canto inferior direito da sua tela.
- Klike sou senbòl glob la anba adwat nan kwen
- तूपाईंको स्क्रिनको तल दायाँ कुनामा रहेको ग्लोब प्रतीकमा
- 点击窗口右下角的环球标志.
- 點擊視窗右下角的環球標誌.
- በማያ ገጹ ታችኛው ቀኝ ጥግ ላይ ያለውን የግሎብ ምልክት

আপনার স্ক্রিনের নীচের ডানদিকে কোণায় গ্লোব প্রতীকে টিপুন।



speak.

fala.



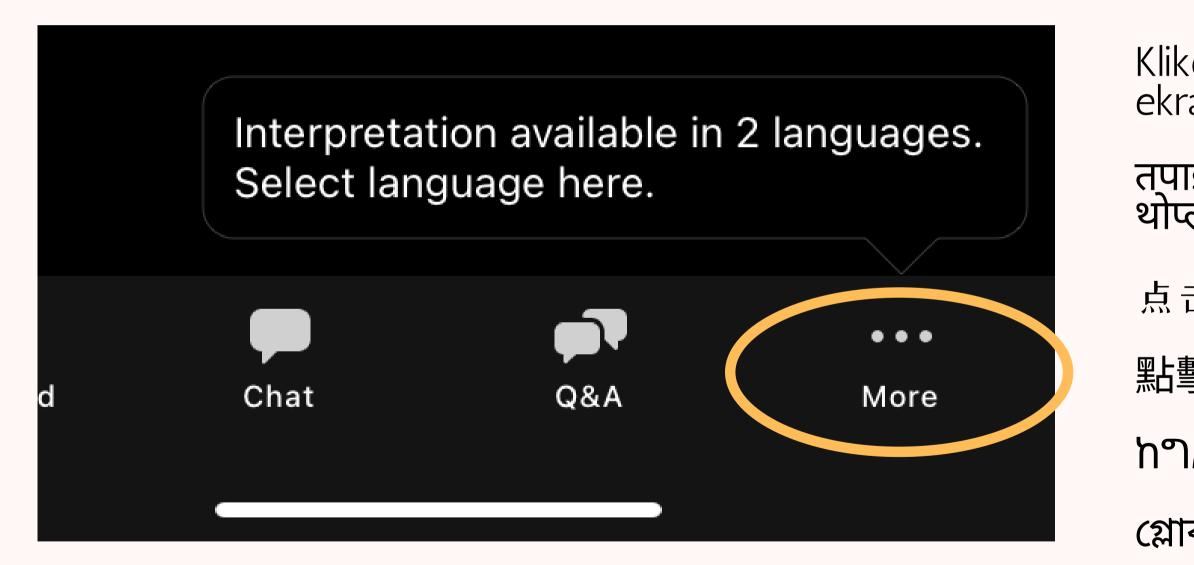
- Select the option for the language you
- Seleccione la opción para el lenguaje que usted habla.
- Selecione a opção para o idioma que você
- Seleksyone opsyon pou lang ou pale a.
- तपाँईंले बोल्ने भाषाको लागि विकल्प चयन गर्नुहोस्।
- 选择您需要的语言.
- 選擇您需要的語言.
- ለሚናገሩት ቋንቋ አማራጩን ይምረጡ።
- আপনি যে ভাষায় কথা বলেন তার জন্য বিকল্পটি নির্বাচন করুন।

حدد خيار اللغة التي تتحدثها.



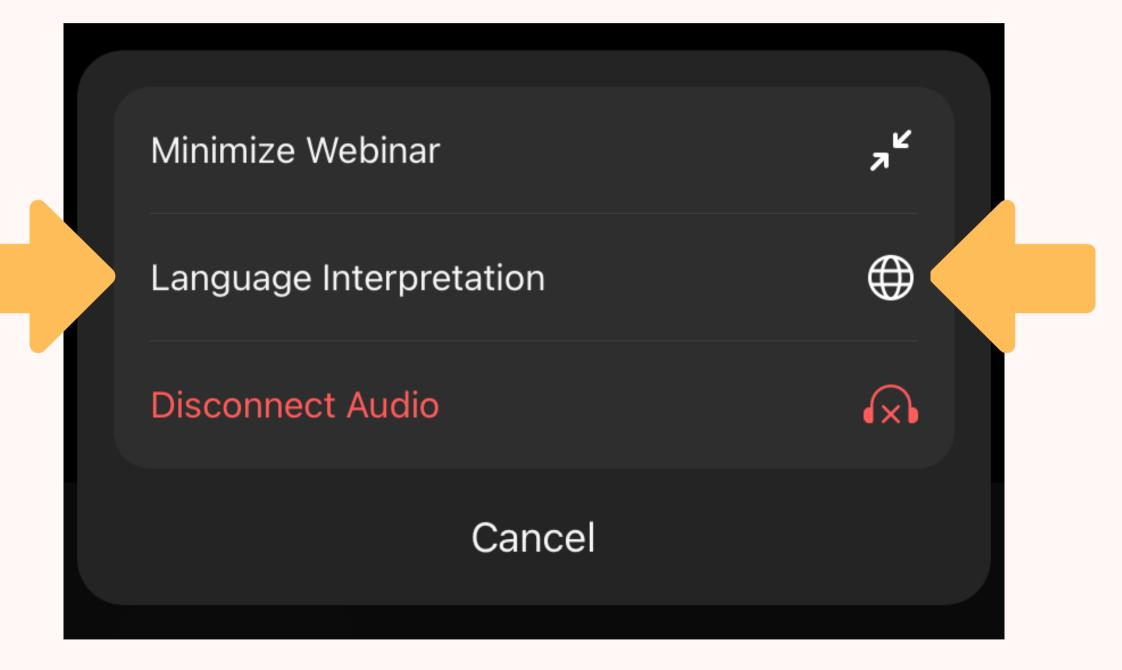
Interpretation on a smartphone Interpretación en un teléfono inteligente Interpretação em um celular smartphone Entèpretasyon nan yon telefòn entelijan (smartphone) स्मार्टफोनमा अनुवाद 在智能手机上翻译 在智慧型手機裡翻譯 이하 ማ 다 운 가 오 가 다 찡 의 하 다 핏 파 다 전 카 파

ترجمة عبر الهاتف الذكى



- Click on the three dots in the bottom right corner of your screen.
- Haga clic en los tres puntos ubicados en la esquina derecha abajo de su pantalla.
- Clique nos três pontinhos no canto inferior direito da sua tela.
- Klike nan 3 pwen anba adwat nan kwen ekran ou an.
- तपाईंको स्क्रिनको तल दायाँ कुनामा तीनवटा थोप्लाहरूमा थिच्नुहोस्।
- 点击右下角的三点.
- 點擊右下角的三點
- ከግሎብ ምልክት ጋር ያለውን አማራጭ ይምረጡ።
- শ্লোব চিহ্ন সহ বিকল্পটি নির্বাচন করুন।
 - حدد الخيار باستخدام رمز الكرة الأرضية.





Select the option with the globe symbol.

Seleccione la opción con el símbolo de globo.

Selecione a opção com o símbolo de um globo.

Seleksyone opsyon ki gen senbòl glob la.

ग्लोब प्रतीकमा विकल्प चयन गर्नुहोस्।

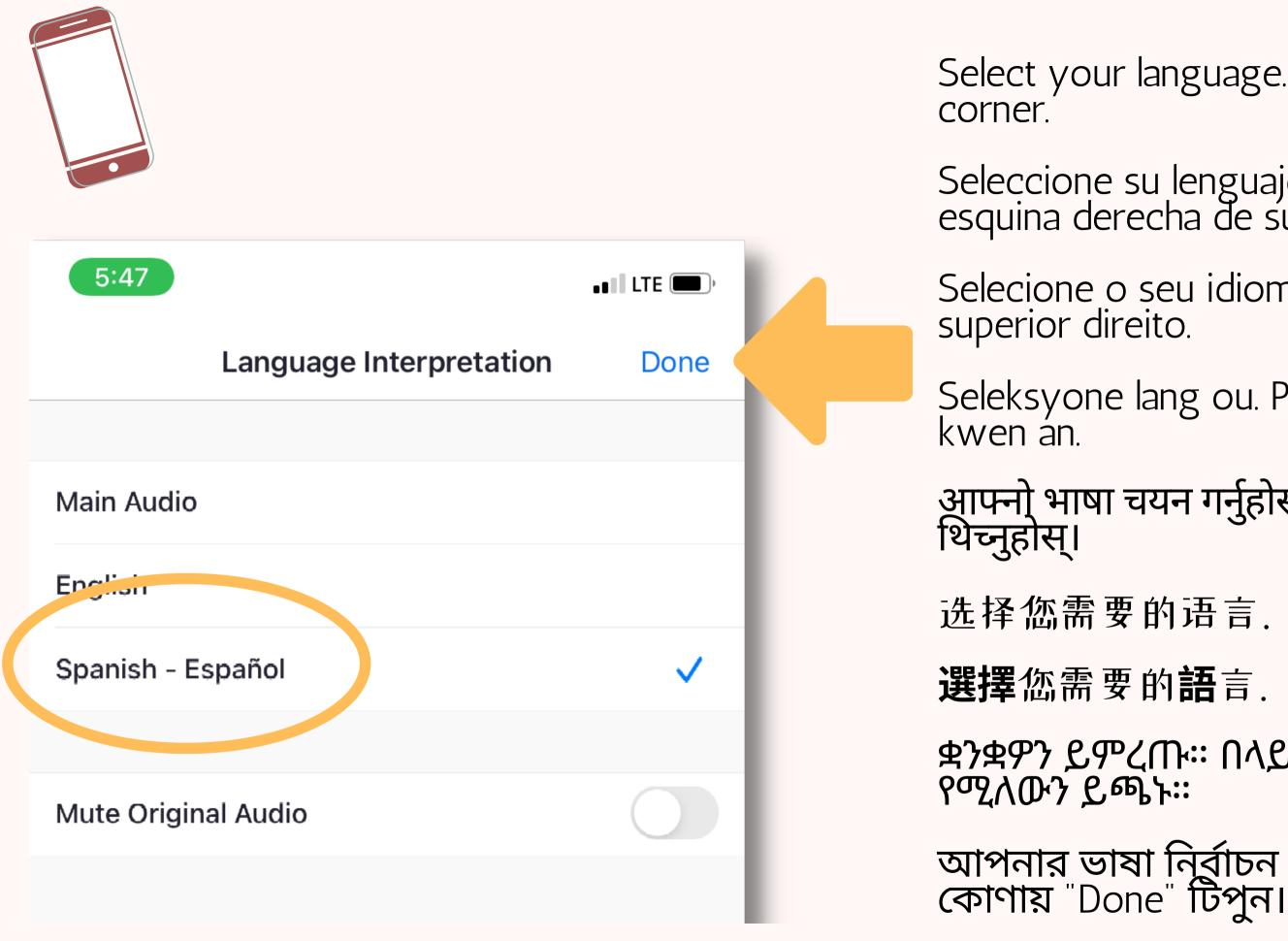
点擊环球标志的选项.

點擊環球標誌的選項.

ከግሎብ ምልክት ጋር ያለውን አማራጭ ይምረጡ።

শ্লোব চিহ্ন সহ বিকল্পটি নির্বাচন করুন।

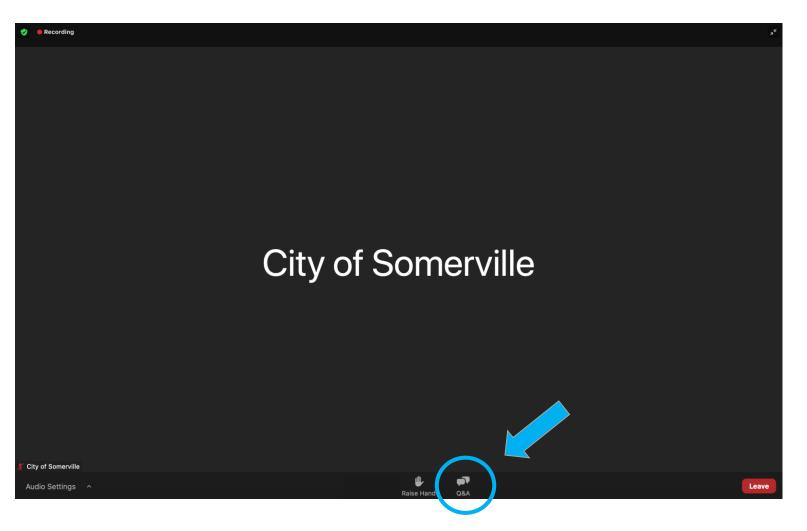
حدد لغتك.



إضغط على "Done" (إنتهى) في أعلى الجانب اليمين.

- Select your language. Press "Done" in the top right
- Seleccione su lenguaje. Presione "Done" arriba en la esquina derecha de su pantalla.
- Selecione o seu idioma. Aperte "Done" no canto superior direito.
- Seleksyone lang ou. Pese "Done" anlè adwat nan
- आफ्नो भाषा चयन गर्नुहोस्। शीर्ष दायाँ कुनामा "Done"
- 选择您需要的语言. 点击右上角的「Done」.
- 選擇您需要的語言.點擊右上角的「Done」.
- <mark>ቋንቋዎን ይምረጡ። በላይኛው ቀኝ ጥግ ላይ</mark> "Done" የሚለውን ይጫኑ።
- আপনার ভাষা নির্বাচন করুন। উপরের ডানদিকে কোণায় "Done" টিপুন।

How to Use Zoom's Q&A Function



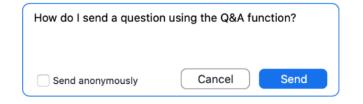
Click the "Q&A" button in the webinar controls bar

Getting Started

Type your question in the bottom of the Q&A window. Click "Send" to submit your question

Welcome to Q&A

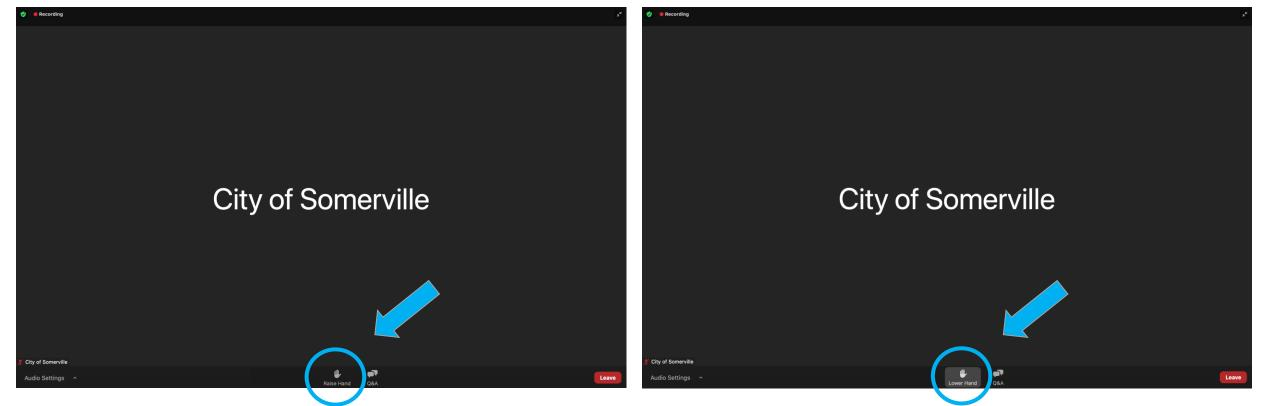
Questions you ask will show up here. Only host and panelists will be able to see all questions.



How to Raise Your Hand to Ask a Question

Click the "Raise Hand" button on the webinar controls toolbar

When your question has been answered, click "Lower Hand"



If you are experiencing technical difficulties, please call: 617-652-0560

If you are calling in: Dial *9 to raise your hand Dial *6 to unmute and mute

Agenda

- 1. Welcome and Introductions (15 minutes)
- 2. Combined Sewer Overflow Planning Background (10 minutes)
- 3. Goals and Priorities (5 minutes)
- 4. Clarifying Questions (10 minutes)
- 5. Discussion on the "Typical Year" Development (15 minutes)
- 6. Audience Survey (5 minutes)
- 7. Question and Answer / Community Feedback Session (1 hour)

Meeting Guidelines

- The meeting is being **recorded**.
- Q&A function is enabled for questions and any technical issues you might experience.
- You may **type questions** at any time using the Q&A feature.
- Please raise your hand if you wish to ask questions.
- Please limit your questions to 1 minute per person so that we can hear from as many people as possible.

Please pace your speech to allow our interpreters time to translate.

Who We Are

Our Sewer Service Areas and the Local Watersheds



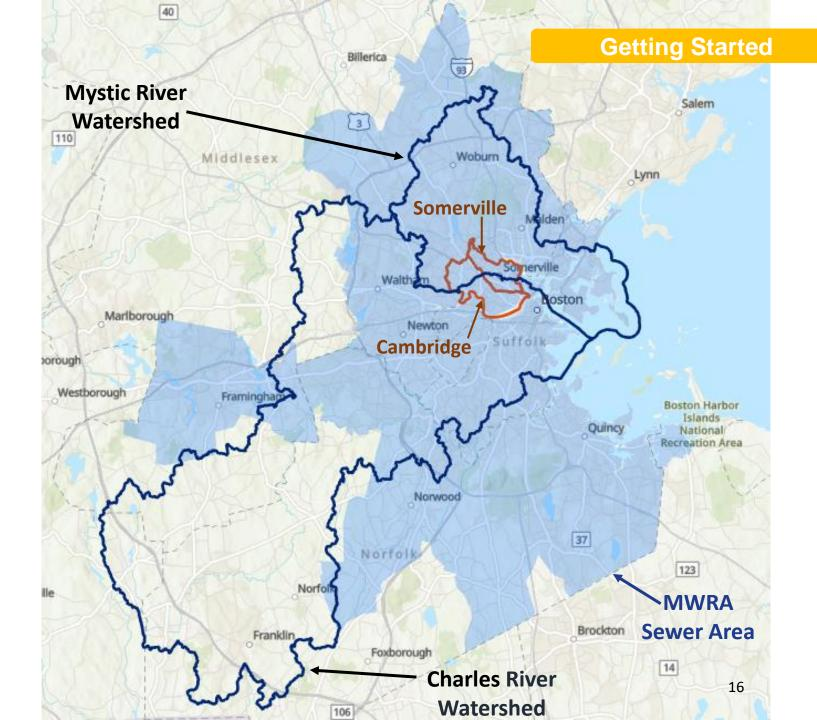
City of Somerville



City of Cambridge



Massachusetts Water Resources Authority (MWRA)





Audience Poll

Getting to Know You

Where do you live?

- a. Arlington
- b. Boston
- c. Cambridge
- d. Everett
- e. Medford
- f. Somerville
- g. Other

Combined Sewer Overflow Planning Background

Presented by: Rich Raiche – City of Somerville

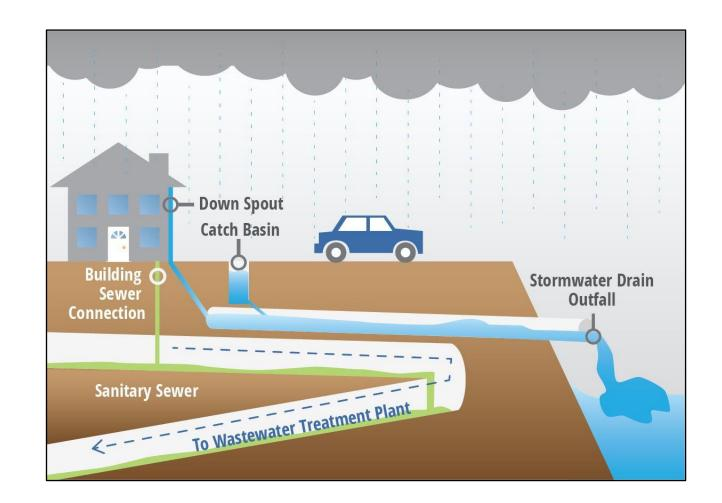
Image Source: https://magazinebeach.org/2013/10/22/fabulous-tour-of-cottage-farm-cso-treatment-plant/

What is a Separate Sewer System?

Two dedicated networks of pipes: one for sanitary flows, and one for stormwater flows.

Residential sewage and industrial wastewater is conveyed to the Deer Island facility for treatment.

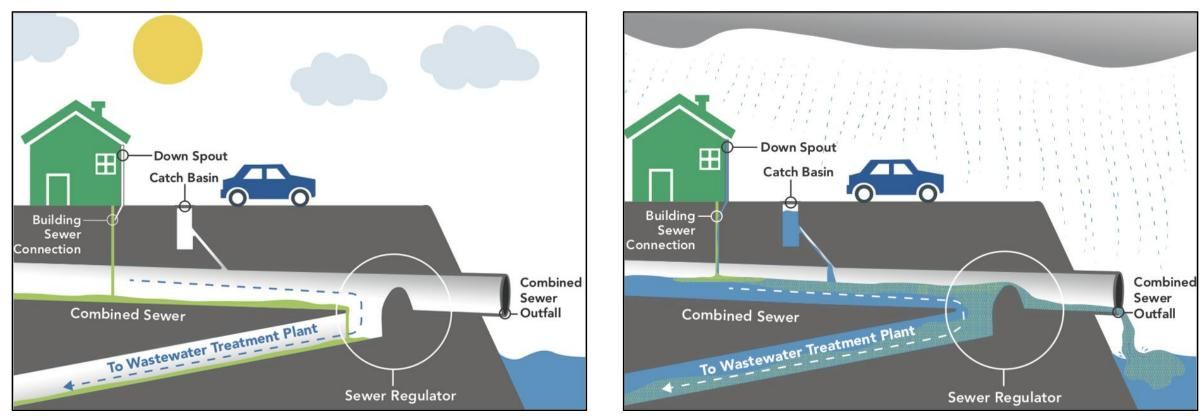
All stormwater runoff is discharged to the Alewife, Charles and Mystic Rivers.



Background

What is a Combined Sewer System?

One network of pipes for both sanitary and stormwater flow.



All sanitary flow and stormwater from most storms is moved to the Deer Island Wastewater Treatment Facility. Occasionally, **excess flow during heavy rain** can cause a combined sewer overflow (CSO) into rivers.

Why are Combined Sewer Overflows Permitted?

When heavy rain overwhelms the combined system, discharges to neighborhoods and buildings occur.





Sanitary Sewer Overflows (SSOs) release sewage in neighborhoods and contribute to local flooding.

System backs up and discharges to basements and garden-level apartments.

CSOs provide controlled relief at known locations to better manage the hazards of a combined system.

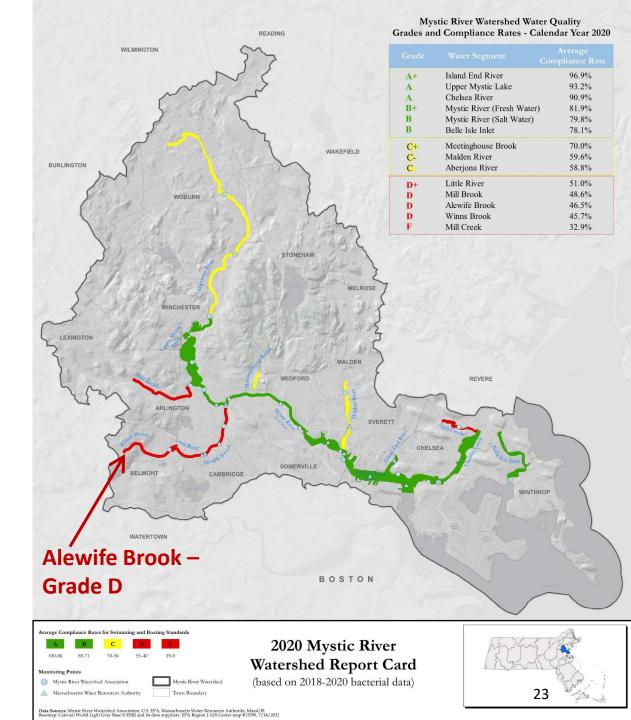
How do CSOs Impact the Environment?

During large storms, CSOs discharge to the Alewife, Charles & Mystic Rivers.

CSOs are mostly stormwater but do contain sanitary wastewater, and discharge bacteria, nutrients, and other pollutants into waterways.

This can impact water quality and river use during and immediately following those heavy rain events.

CSOs do not cause flooding but they do impact stormwater water quality. Stormwater from separated systems causes flooding and also impacts water quality.



How do CSOs & Stormwater Pollution Impact You?

CSOs and stormwater discharges can impact your communities during and after storm events by:

- Making rivers unsafe for swimming or fishing
- Impacting appearance debris, oil slicks, odor

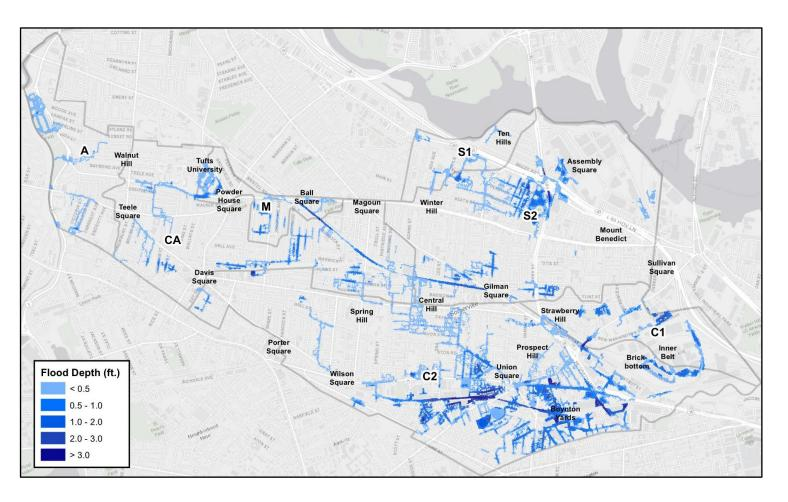




The Impact of Climate Change

As our climate continues to change, more intense rainfall will make flooding and CSOs worse in the region.

• For more information, refer to the Cambridge and Somerville websites and reports



Control Plans Goals & Priorities

Presented by: Brian Kubaska – Massachusetts Water Resources Authority

What is a CSO Control Plan?

2

Commonwealth of Massachusetts Department of Environmental Protection

ENVIRONMENTED STATES , JONESP

EPA & MassDEP Requirements **CSO Control Plan**

Complies

Data Driven





A plan to meet water quality and CSO discharge requirements.

Goals & Priorities

Assess how well
proposed improvements
perform under an agreed
upon year of storm
events (typical year)

The Planning Process

Assess Conditions	Develop Plans	Submit Final Plans**
 Present Day Future Develop a Typical Year 	Develop Combined Sewer System Control Plans including alternatives that use information from assessment and engagement	Initial Schedule**:Draft Plan: June 2023Final Plan: December 2023

**We requested a schedule extension

The Planning Process



Feedback from public engagement will be used in all stages of the planning process.

3. An in-depth alternative analysis

Goals and Priorities

- <u>Goals</u> specific objectives to be <u>achieved by the CSO Control Plan recommendations</u>. What is the purpose of this planning process?
 - Develop a new Typical Year to reflect future climate conditions
 - Develop, assess, and select alternatives for decreasing / eliminating CSOs
 - Identify alternatives to improve water quality in the Charles River, Mystic River, and Alewife Brook
 - Engage with the community throughout the planning process
 - Consider and address impacts of CSOs on **Environmental Justice** communities

Goals and Priorities

 <u>Priorities</u> – important issues to be <u>incorporated into the development of alternatives</u>. How do we optimize resources through the planning process to address goals and priorities?

We want to hear from you!

Clarifying Questions and Answers

Introducing the Technical Experts

Lead Author: Indrani Ghosh, Ph.D. Senior Technical Leader, Weston & Sampson

Lead Reviewer: Arthur DeGaetano, Ph.D. Professor, Earth and Atmospheric Sciences Department, Cornell University

Typical Year Development

Presented by: Dr. Indrani Ghosh – Weston and Sampson (on behalf of the City of Cambridge)



What is a "Typical Year"?

A **Typical Year** is a full year of rainfall data that best represents rainfall conditions over a period of time.

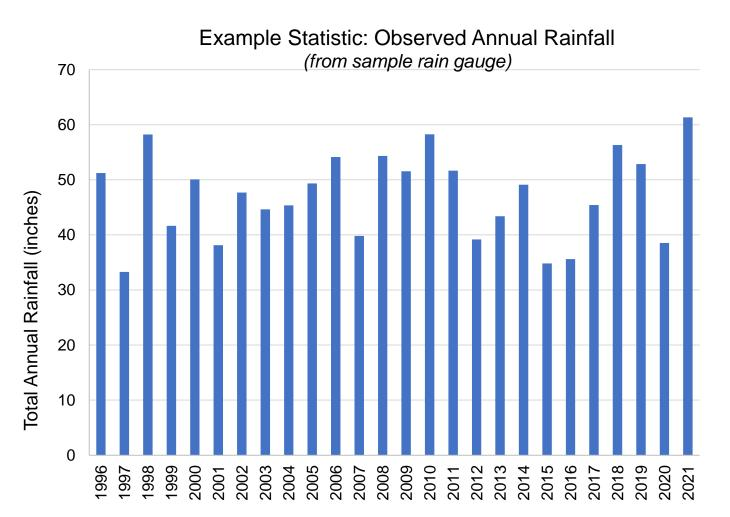


Image Source: https://www.mass.gov/doc/storm-fact-sheet-english-0/download

Why Develop a Typical Year?

Required by EPA's CSO Control Policy requirements:

- Rainfall fluctuates from year to year, and we need to find a representative "average" year for planning, using statistics and the best available rainfall data.
- Test the performance of CSO controls during rain events on an **annual average** basis.



How is the Typical Year Used?

Used throughout the CSO control planning process

- <u>During Development:</u> To identify and test alternatives.
- <u>During Implementation:</u> Sets a **benchmark** to measure and assess progress.

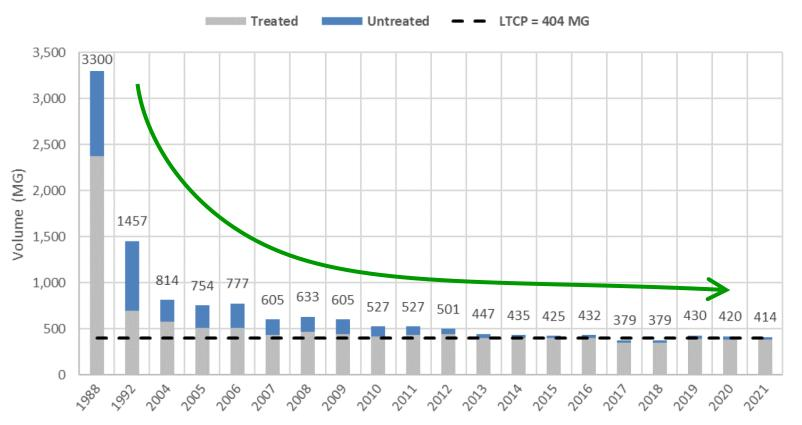
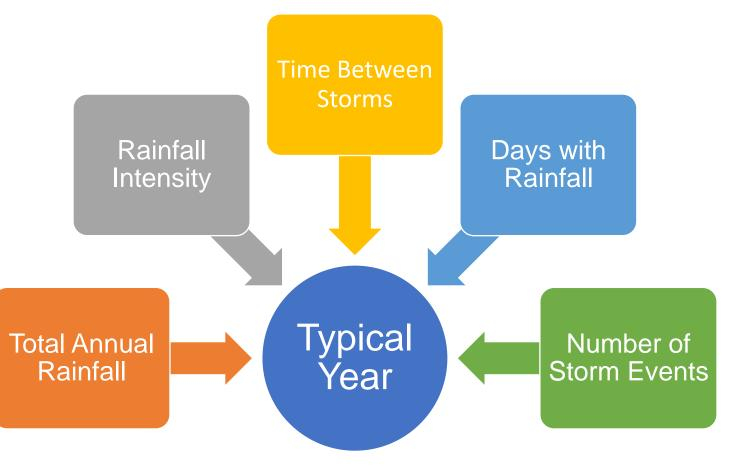


Figure 1-1. Estimated Treated, Untreated and Total CSO Volume in the Typical Year, 1988-2021.

How is the Typical Year Developed?

- Data-driven process analyzing rainfall patterns to identify the best match year.
- Uses real data to assess alternatives and measure performance.



For more information, refer to the Typical Year Technical slides at the following website: <u>http://www.cambridgema.gov/csoPlanning</u>.

Considering Climate Change

 This CSO Control Plan Update process is unique because the Typical Year used will consider future climate change projections, including higher intensity rainstorms.

Currently, there is no EPA/DEP guidance to develop a **Future Typical Year**



Image Source: https://patch.com/massachusetts/somerville/weather

Developing a Future Typical Year

Identified the Future Period (2040-2069)

- This is a first of its kind approach,
- Involves collaboration with leading climate scientists, and
- Is consistent with the Massachusetts Climate Resilience Design Standards.

For more information, refer to the Typical Year Technical slides at the following website: <u>http://www.cambridgema.gov/csoPlanning</u>.

Assessed two Greenhouse Gas (GHG) Emissions Scenarios

Analyzed multiple Global Climate Models (GCMs)

Compared Results to Observed Rainfall Data

Identified 2050 Future Typical Year for use in Updated CSO Control Plans (in-progress)

Typical Year

Developing a Future Typical Year

- ✓ Planning ahead to 2050, (Analyzing 2040-2069)
- ✓ Comparing 2 Greenhouse Gas (GHG) Emissions Scenarios
- ✓ Using 11 Global Climate Models
- Analyzing rainfall patterns across the region

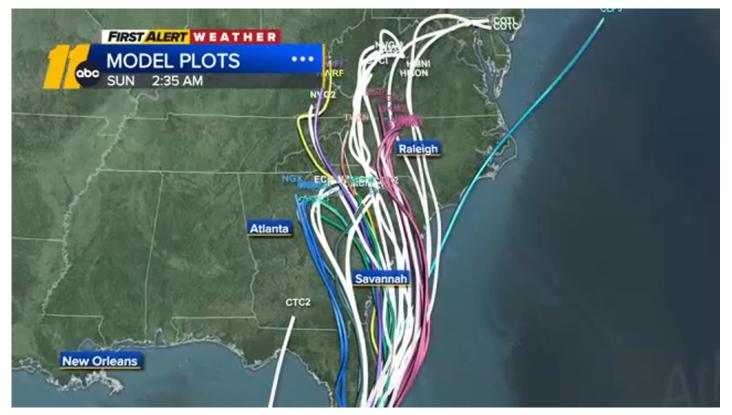
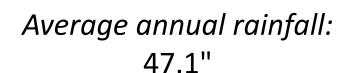


Image Source: https://abc11.com/hurricane-tracker-ian-in-nc-impact-update-florida/12274760/

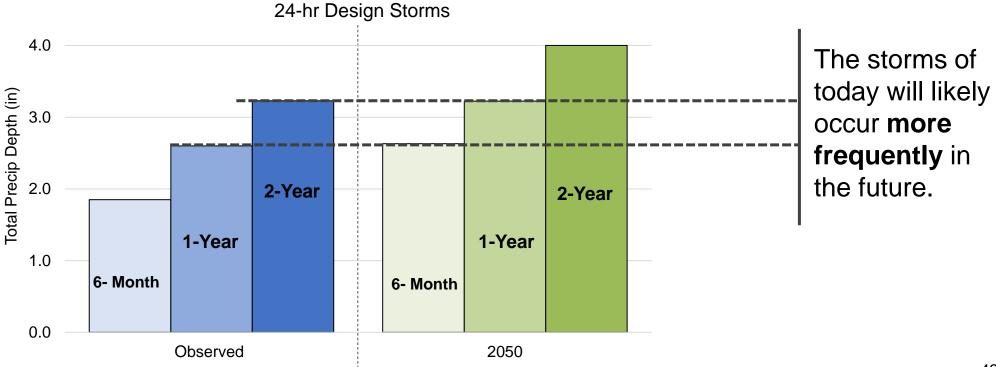
Typical Year

Preliminary Findings

Observed (1996-2021)



Average annual rainfall: From a Sample Gauge 49.5"



Future (2040-2069), RCP8.5

Next Steps

- Finalize the Future Typical Year.
- Use the Future Typical Year to identify CSO mitigation alternatives.
- Refine CSO mitigation alternatives using design storms.

✤ For more information, refer to the Typical Year Technical slides at the following website: <u>http://www.cambridgema.gov/csoPlanning</u>. Please provide all comments by January 5th, 2023.

Audience Survey

Please complete the survey by Thursday, January 5, 2023

tinyurl.com/CSOplansurvey



Questions & Feedback

1. By January 5th, 2023, submit comments using the Survey:

tinyurl.com/CSOplansurvey



2. After January 5th, 2023, submit questions, comments, and feedback via email (include "CSO Control" in the subject):

- Cambridge: Catherine Woodbury <u>cwoodbury@cambridgema.gov</u>
- Somerville: Lucica Hiller <u>Ihiller@somervillema.gov</u>
- MWRA: Brian Kubaska Brian.Kubaska@mwra.com